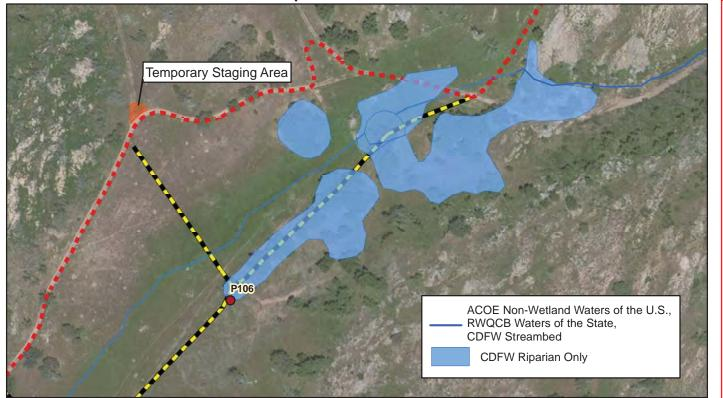
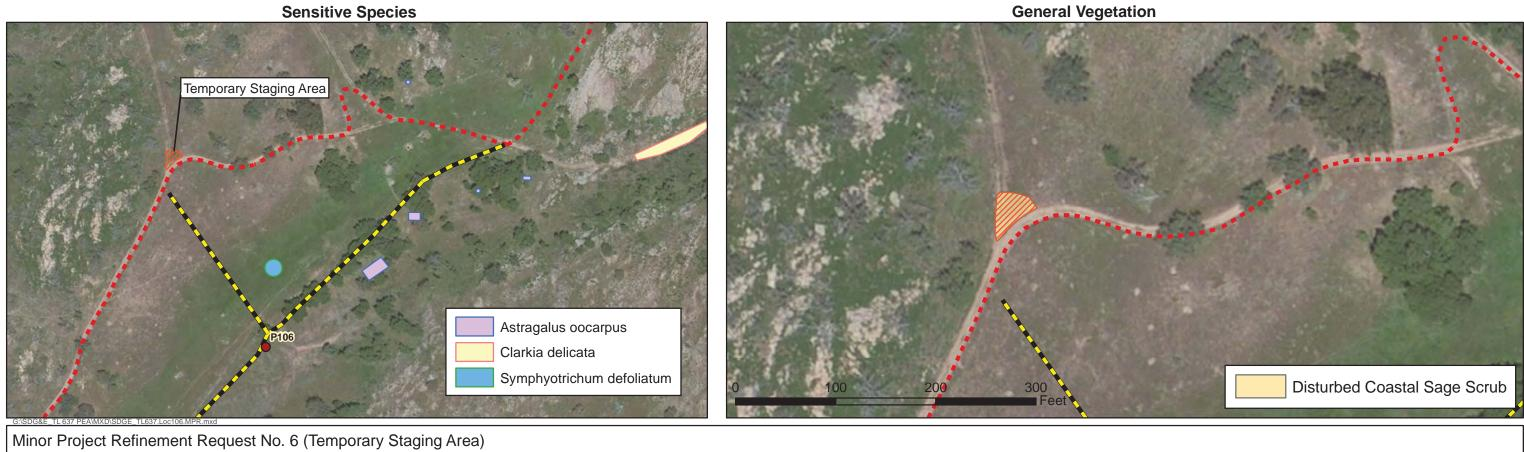
**Aquatic Resources** 



Confidential - Not for Public Distribution

**Sensitive Species** 

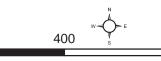


800



Tie-Line 637 Wood-To-Steel Project

SDGF **CTRC** A Sempra Energy" utility



Proposed Pole New Work Area

1,200 Feet



## Footpath ----- Existing Access Road

Service Layer Credits: Source: Esri, DigitalGlobe, GeoEye, i-cubed, USDA, USGS, AEX, Getmapping, Aerogrid, IGN, IGP, swisstopo, and the GIS User Community